

Road Running Technical Council USA Track & Field Measurement Certificate



Name of the course Brew City 10K	Distance 10 km
Location (state) WI	(city) Milwaukee
Type of course: Road Race	
Measuring Methods: Bicycle	
Measured By Peter Starykowicz - 1152 Ensell Rd - Lake Zurich	, IL 60047 - (224) 757-5425 - colin@allcommunityevents.com
Race Contact Alex Seavey - 1152 Ensell Rd - 6308092686 - ale	ex@allcommunityevents.com
Date(s) when course measured: 04/11/2023	
Number of measurements of entire course: $\underline{2}$ Course Config	guration: keyhole (out/loop/back)
Elevation (meters above sea level) Start <u>178.92</u> Finish <u>178.9</u>	<u> 22 Lowest 177.7 Highest 194.16</u>
Straight line distance between start and finish 41.58 m	Orop 0.00 m/km Separation 0.42 %
Type of surface: Paved 100 % Dirt 0 % Gravel 0	<u>%</u> Grass <u>0</u> % Track <u>0</u> %
Effective date of certification: April 13, 2023 Ce	ertification code: WI23006DM
	te to Race Director: Use this Certification Code
in a	Il public announcements relating to your race.

Be It Officially Noted That

Based on examination of data provided by the above named measurer, the course described above and in the map attached is hereby certified as reasonably accurate in measurement according to the standards adopted by the Road Running Technical Council. If any changes are made to the course, this certification becomes void, and the course must then be recertified.

Verification of Course --- In the event a National Open Record is set on the course, or at the discretion of USA Track & Field, a verification measurement may be required to be performed by a member of the Road Running Technical Council. If such a remeasurement shows the course to be short, then all pending records will be rejected and the course certification will be cancelled.

This certification expires on December 31 of the year: 2033

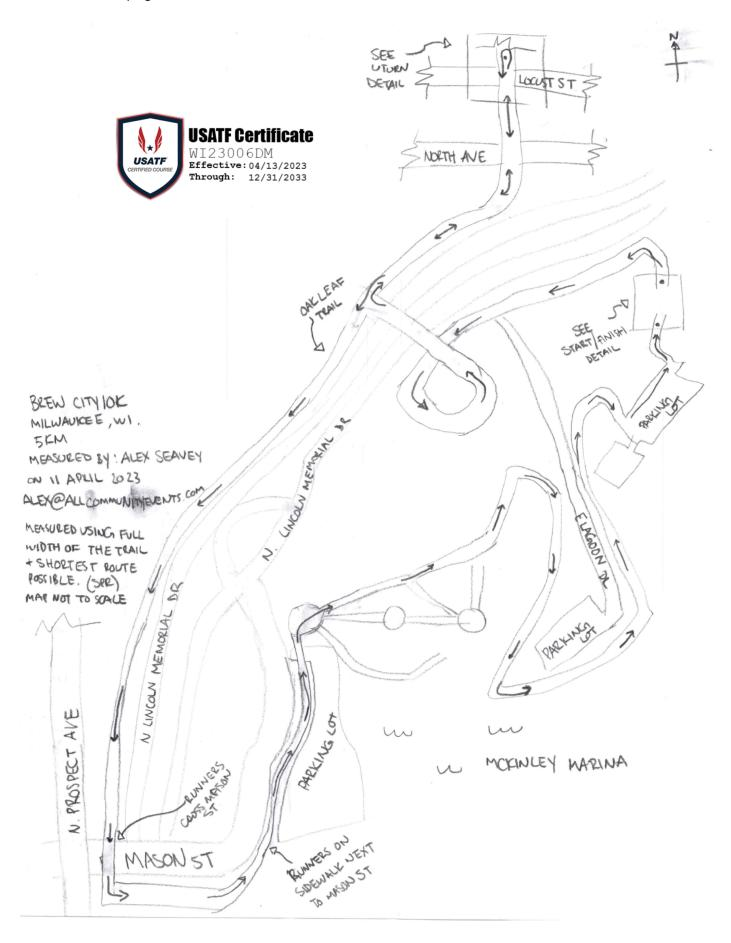
Davidanore

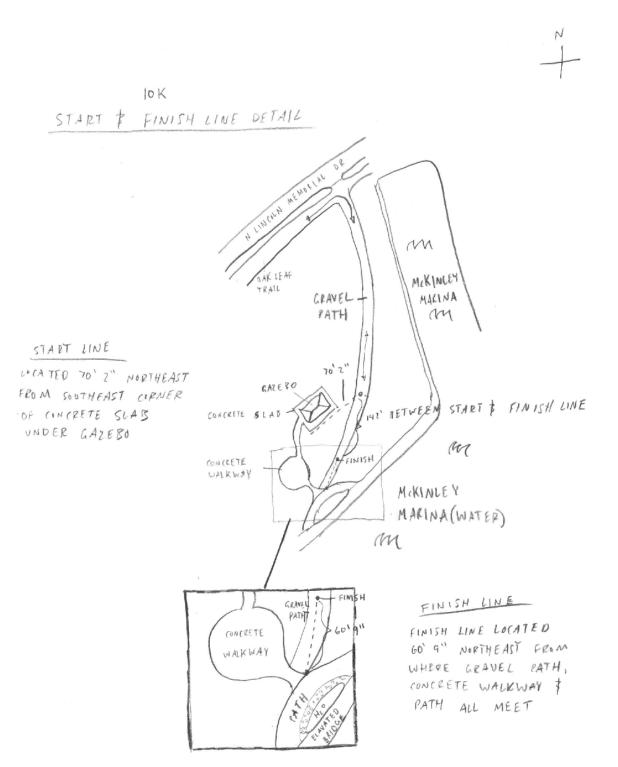
AS NATIONALLY CERTIFIED BY:

Date: <u>April 24, 2023</u>

David Moore - USATF/RRTC Certifier - 3112 E Edgemere Dr, Appleton WI 54915

(920) 840-4582 - dave.moor@yahoo.com





LOCUST ST

RUNNERS GO UNDER
LOCUST ST BRIDGE

START FINISH DETAIL

START FINISH DETAIL

START FINISH

DETAIL

START FINISH

DETAIL

START FINISH

DETAIL

SOUTHEAST

CONCRETE

SLAB

ONDER GAZEBO

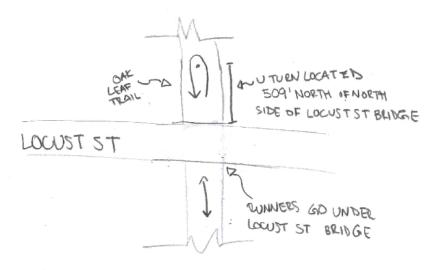
MCEINLEY

MARINA

LOCATED GO', 9" MORTHEAST OF

TOL U TUEN DETAIL

WHERE 2 SIDENALK WOINTS MEET



START FINISH DETAIL

START LOCATED 70', 2" SOUTHEAST

OF SOUTHEAST CORNER OF CONCRETE

SLAB UNDER GLAZEBO

CONCRETE

10:2"

MCEINLEY

MARINA

FINISH LOCATED 60', 9" MORTHEAST OF

IOL U TUEN DETAIL

WHERE 2 SIDENALK WOINTS MEET

