

Road Running Technical Council USA Track & Field Measurement Certificate



Name of the course Brew City Half Marathon		Distance 21.0975 km
Location (state) WI	(city) Milwaukee	
Type of course: Road Race		
Measuring Methods: Bicycle		
Measured By Peter Starykowicz - 1152 Ensell Rd - Lake Zur	ich, IL 60047 - (224) 757-5425	- colin@allcommunityevents.com
Race Contact Colin Pekovitch - 1152 Ensell Rd 847-373-2	937 - colin@allcommunityevent	s.com
Date(s) when course measured: 04/11/2023		
Number of measurements of entire course: 2 Course Co	nfiguration: several out/back	sections
Elevation (meters above sea level) Start <u>178.92</u> Finish <u>17</u>	8.92 Lowest <u>178.92</u> Highes	st <u>199.64</u>
Straight line distance between start and finish 0 m	Drop <u>0.00</u> m/km Seg	paration <u>0.00 %</u>
Type of surface: Paved 100 % Dirt 0 % Gravel 0	% Grass 0 % Track	0 %
Effective date of certification: April 13, 2023	Certification code: W	/I23004DM
Ī	Note to Race Director: Use this	Certification Code
li	n all public announcements rela	ating to your race.

Be It Officially Noted That

Based on examination of data provided by the above named measurer, the course described above and in the map attached is hereby certified as reasonably accurate in measurement according to the standards adopted by the Road Running Technical Council. If any changes are made to the course, this certification becomes void, and the course must then be recertified.

Verification of Course --- In the event a National Open Record is set on the course, or at the discretion of USA Track & Field, a verification measurement may be required to be performed by a member of the Road Running Technical Council. If such a remeasurement shows the course to be short, then all pending records will be rejected and the course certification will be cancelled.

This certification expires on December 31 of the year: 2033

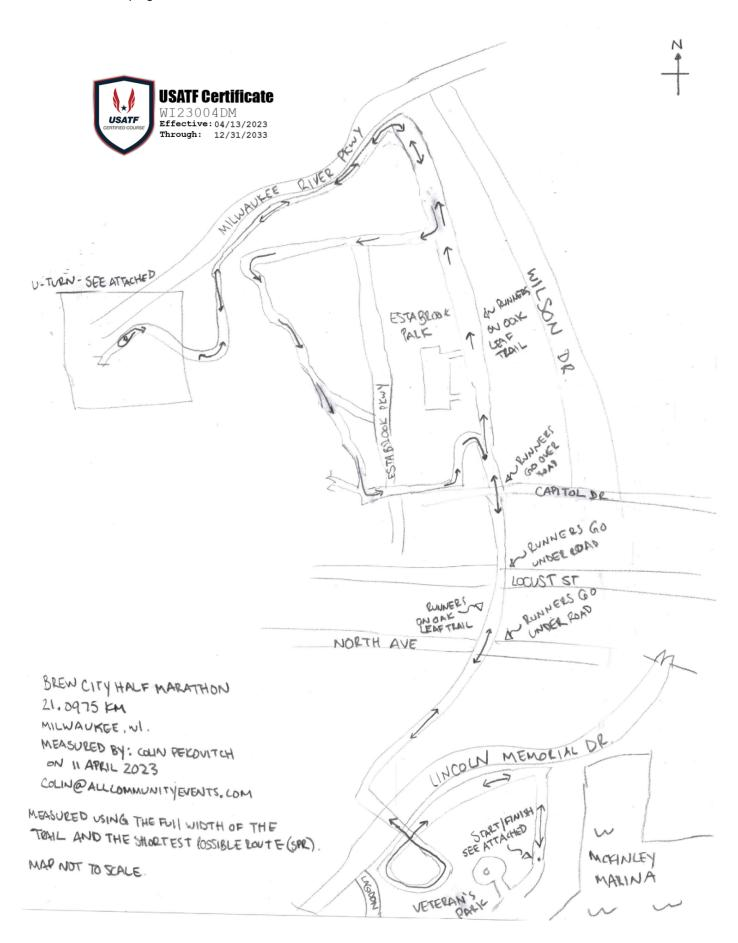
Davidanore

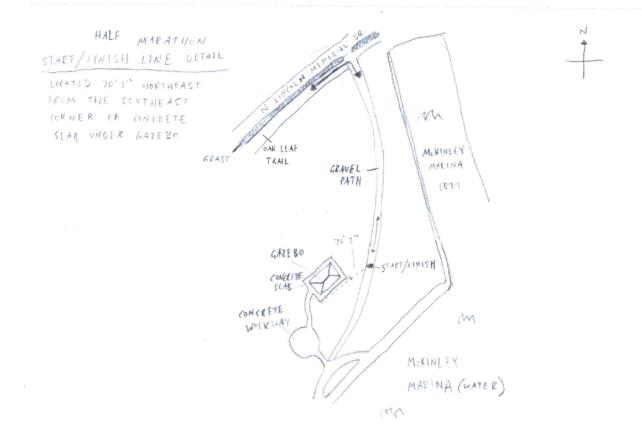
AS NATIONALLY CERTIFIED BY:

Date: April 24, 2023

David Moore - USATF/RRTC Certifier - 3112 E Edgemere Dr, Appleton WI 54915

(920)~840-4582 - dave.moor@yahoo.com





HALF MARATHON

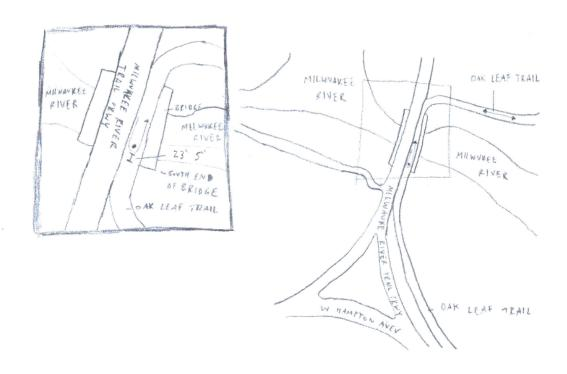
U-TURN DETAIL

U-TURN LOCATED 23' 5" NIRTH

OF THE SOUTH END OF

BRIDGE



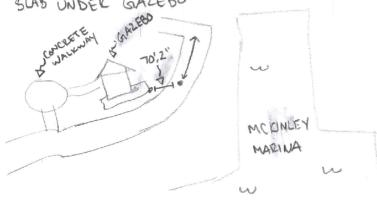


START FINISH DETAIL

-LOCATED 70', 2" SOUTHEAST

OF SOUTHEAST LORNER OF CONCRETE

SLAS UNDER GAZEBO



U TURN DETAIL



U TULN LOCATED 33, 9.5" NOLTH OF SOUTH END OF BRIDGE OVER MILWAUKEE RIVER